

# **Development of Daylight Availability Maps in Italy:** methodology and validation.

F. Spinelli, D. latauro, P. Signoretti, L. Terrinoni, M. Zinzi



**ENEA, Italian National Agency for New Technologies Energy and Sustainable Economic Development Rome, Italy** 

## Introduction

The natural light plays a crucial role on the energy and environmental performances of buildings.

The energy need for electric lighting in European buildings, is currently calculated according to the procedure defined in EN15193:2007, but a critical aspect to evaluate the energy saving potential of lighting is the assessment of the daylight contribution.

Climate-based daylight modelling (CBDM) can provide better support for buildings applications, but require a large dataset of daylight data for different zone.

## Methodology

The definition of a luminous efficacy model [ $\eta$ ], allows to convert radiometric quantities, Global, Diffuse and Direct Irradiance [ $E_{gh}$ ,  $E_{dh}$ ,  $E_{bn}$ , in W/m<sup>2</sup>], into photometric quantities, daylight illuminance [ $I_{gh}$ ,  $I_{dh}$ , I<sub>bn</sub> in lux]. The following equations describe the Italian model applied to derive daylight illuminance data, starting from solar radiation data.

$$\begin{cases} E_{gh} = \eta_{gh}I_{gh} & E_{dh} = \eta_{dh}I_{dh} & E_{bn} = \eta_{bn}I_{bn} \\ \eta_{gh} = \lambda \cos^{a} \vartheta_{z} e^{-b(90^{\circ} - \vartheta_{z})} (1 - \phi \Delta) \\ \eta_{dh} = \alpha \Delta^{-\beta} \\ \eta_{bn} = \frac{(\eta_{gh} - \eta_{dh}k)}{1 - k} \end{cases}$$

Metrics based on experimental measures carried out in Italy.

```
\lambda = 129.46 \, lm \cdot W^{-1}
a = 0.122
b = 0.029
```

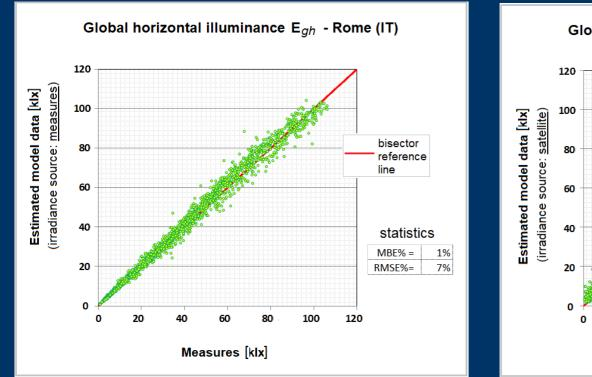
In this poster is described the methodology applied to build Typical Meteorological Years (TMYs) for outdoor illuminance and develop daylight availability maps for the Italian territory.

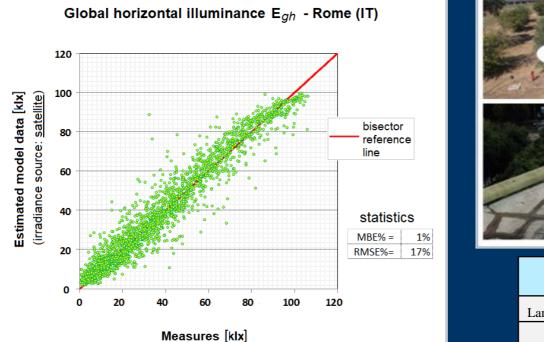
 $\begin{vmatrix} k = I_{dh} / I_{gh} \\ \Delta = m I_{dh} / I_{0n} \end{vmatrix}$ 


 $\phi = 0.07595$  $\alpha = 85 \, lm \cdot W^{-1}$  $\beta = 0.28$ 

## Validation of model

The results obtained, have been validated with ground measurements (monitoring period 2015-2017), carried out in three different Italian sites, to test the effectiveness of model, taking into account different latitudes of Italian territory: Milan, Rome and Lampedusa island.







Northern Italy

Egh, Edh

Milan

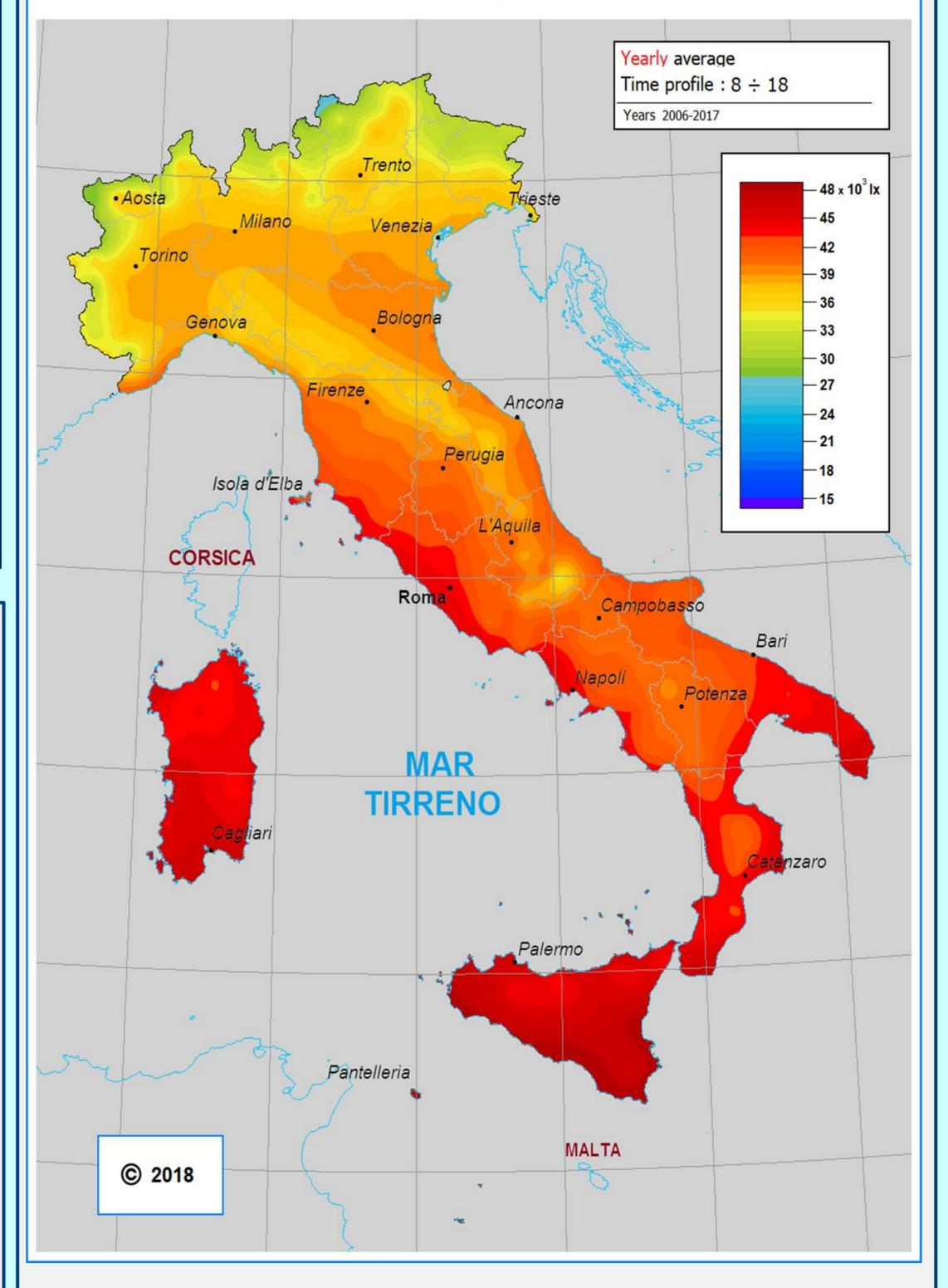
#### The values of statistical indices MBE and RMSE show the effectiveness of the model and

# **Development of daylight maps**

The application of ordinary kriging has allowed to reproduce the natural spatial pattern of daylight illuminance, and develope daylight maps for the whole Italian territory.

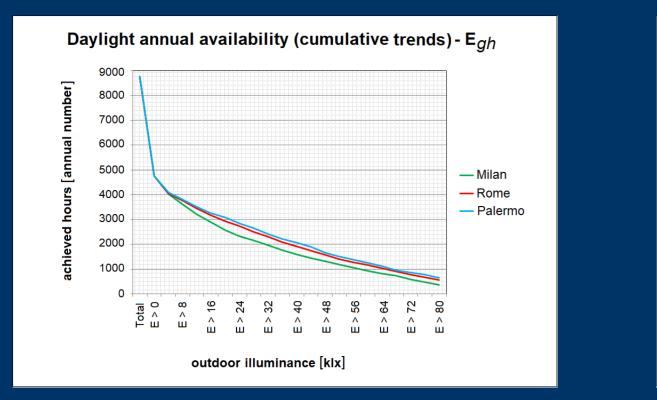
#### ITALIA

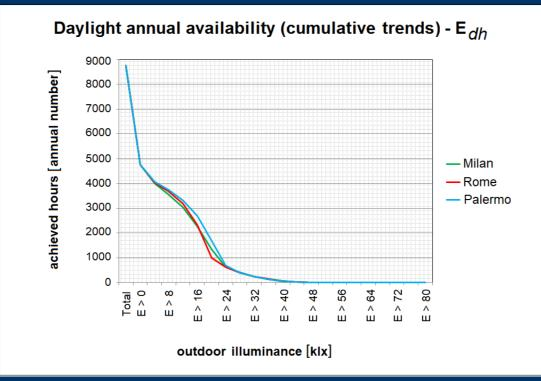
#### Global Horizontal Daylight Illuminance



# **Results: daylight availability diagrams**

The luminous efficacy model, as defined, has allowed to calculate Typical Meteorological Years (TMYs) for all components of outdoor illuminance (global, diffuse and direct) for 243 Italian sites, considering different time profiles selected to evaluate the potential daylight autonomy.





The daylight availability expressed by cumulative curves as shown in the figures above, allow to evaluate the percentage of hours in the year in which, a specific value of outdoor

### Conclusions

